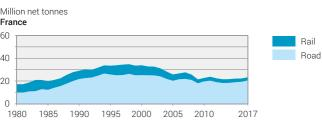
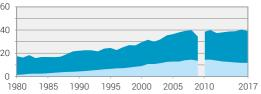
Transalpine goods traffic volumes

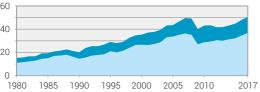
Mt. Cenis/Fréjus-Brenner alpine arc



Switzerland¹



Austria



¹ Change of method for roads transport: As of 2010, control station data from the performancerelated heavy vehicle fee are used (until 2009: data were taken from the Swiss automatic road traffic counts).